






















## Site Verification Report


	Front Side(L)	1.20	[1.20]	Rear	0.90	0.90	
vailable (in meter):	Frank	As per Application			As per Application		
inimum setbacks		1:					
	127.50				[127.50]		
Plot Area (in Sqm):	As per Application			As pe	As per Site Visit		
	Side(L)	11.75	11.75	Side(R)	10.76	10.76	
	Front	9.27	9.27	Rear	13.15	13.15	
lot Dimensions (in etre):		As per application	As per Site Visit		As per application	As per Site Visit	
vailable:		11-11 141 II-18	Harris II				
s per LSC: ctual road reserve	•						
Road reserve available	0						
lumber of boundary illar identified at site:	•						
lumber of corner/pillar lost as per LSC or land lease:	4						
ype of Occupancy as er regulation 3(38)(2)?:	YES						
ype of Construction Alteration/Re-erection/ tc.) is correct?:	YES						
Type of building Constructed as per egulation 3(10) Ordinary/Semi- Permanent/Permanent)?:	YES						
lazard Zone:	MEDIUM						
and use as per proposal?:	NO						
Stratum as per Master Plan Vision 2030?:	YES			3			
Address of the Proposed Construction is Correct?:	YES						
Address of the Owner is Correct?:	YES						
Verification submitted from:	View Map (https://obpas.amcmizoram.com/verification/3183/location)						
Date of Verification:	29th August 2019 (Thursday) 01:36:57 PM						
Verified By:	Laizuiliar	na , (Junior Engineer)					

□ Brief							
Average Slope(%):	As per Application	As per Site Visit					
	25.00						
Category of Plot:	93 - 130 <b>Sq. m</b>		_				
Built up to Road & Boundary:	YES						
Side less than 9m:	NO						
rregular plot, not more han 150 Sq. m:	127.50 Sq. m						
Distance from low/medium voltage lines below 11KV line (in meter):	Horizontal	Vertical	A				
	20.00 (Minimum 1.2 m)	0.00 (Minimum 2.5 m)					
Distance from high voltage lines below 11KV line (in meter):	Horizontal Vertical						
	0.00 (Minimum 2 m)	0.00 (MinImum 3.7 m)					
xisting to be	nit						
xisting to be emolished:	yes						
ny other existing ructure as per the ofinition of Regulation c. 3:	nil						
disting drainage/public ainage available with andition:	Possible as per drawing						
Person present during ite visit:	On behalf of	Name					
	Applicant	present					
	Technical License Holder	present					
	Local Council	nil					
	Other	nil					
e Visit Photos:							
17.0							

☐ Brief




(./AMC \_ Aizawl Municipal Corporation\_files/w8lKwhY8Tr6y2VdUMgBQs30TCWkX7rXi3r8gYOAXEQxrO0eZeZ290819133643.JPG)



(./AMC \_ Aizawl Municipal Corporation\_files/ZOTbgUsurnFD7uL5UvaXNThiqWj6cPjDQ6Xb0dZxRMR1IPgDfs290819133643.JPG)

□ Brief



(./AMC \_ Aizawl Municipal Corporation\_files/YNTOTwxr9nq5lQj6J3OKK3mtix7goosZB7pAaz8o0EGJAmHYMi290819133648.JPG)



(./AMC \_ Aizawl Municipal Corporation\_files/JgOsaWwKm0qzkcwul0M44DK3aMl02dM38dC1SiyAsiWbdJEDBV290819133646.JPG)